The area told as a story. An inquiry into the relationship between verbal and map-based expressions of geographical information.

### Underspecified, Ambiguous or Formal Problems in Creating Maps Based on Texts

Øyvind Eide Department of Digital Humanities, King's College London http://folk.uio.no/oeide/dg/ oyvind.eide@kcl.ac.uk

2 May 2012

The Research Council of Norway King's College London

> The area told as a story. An inquiry into the relationship between verbal and map-based expressions of geographical information.

### Overview

- Method
- Results
- Interpretations
- Observations

#### Not using CRM directly, but influenced by it

2 May 2012

The Research Council of Norway King's College London 2

The area told as a story. An inquiry into the relationship between verbal and map-based expressions of geographical information.

# Hypothesis

Types of geographical information exist that can be stored in and read from texts, but which are impossible to express as geographical maps without significant loss of meaning

2 May 2012

The Research Council of Norway King's College London

> The area told as a story. An inquiry into the relationship between verbal and map-based expressions of geographical information.

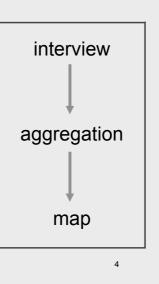
## Case study: text vs. map

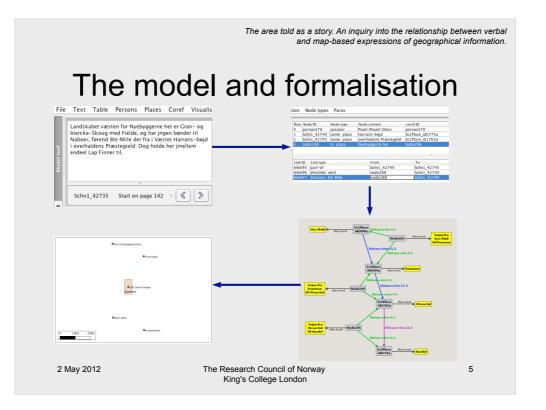
Schnitler: Scandinavia, 1740's

- From overlapping tax areas to borders between states
- Information gathering
- Common people seen as a source to information based on their knowledge, not on their status

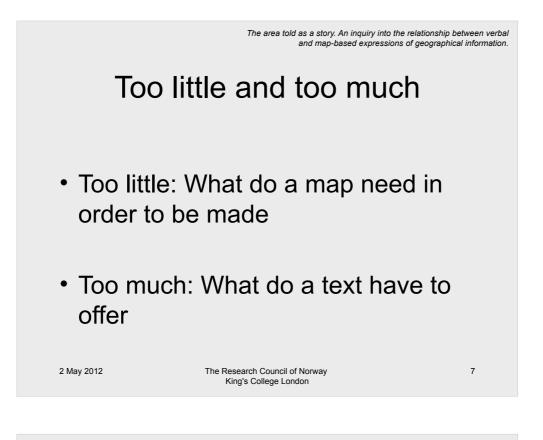
2 May 2012

The Research Council of Norway King's College London









The area told as a story. An inquiry into the relationship between verbal and map-based expressions of geographical information.


## Too little: underspecification

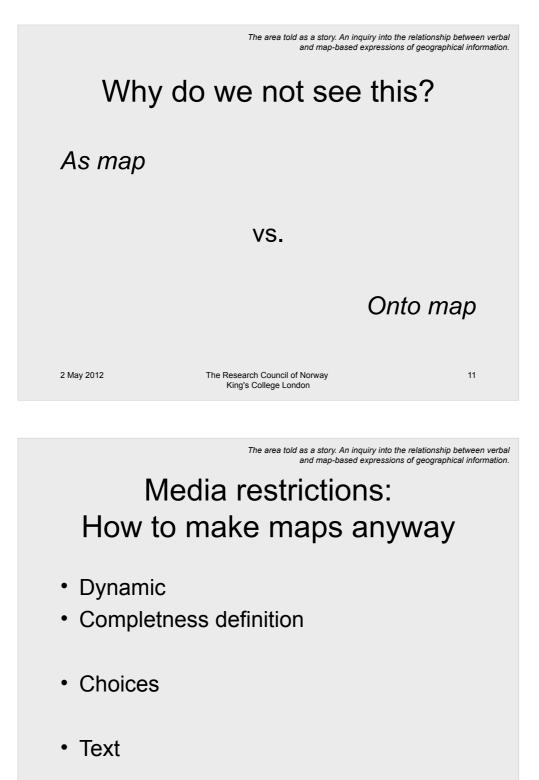
"A verbal text describing a spatial phenomenon in a way that can be understood as two or more significantly different phenomena by a competent reader, thus, an ambiguity stemming from a lack of information."

2 May 2012

The Research Council of Norway King's College London

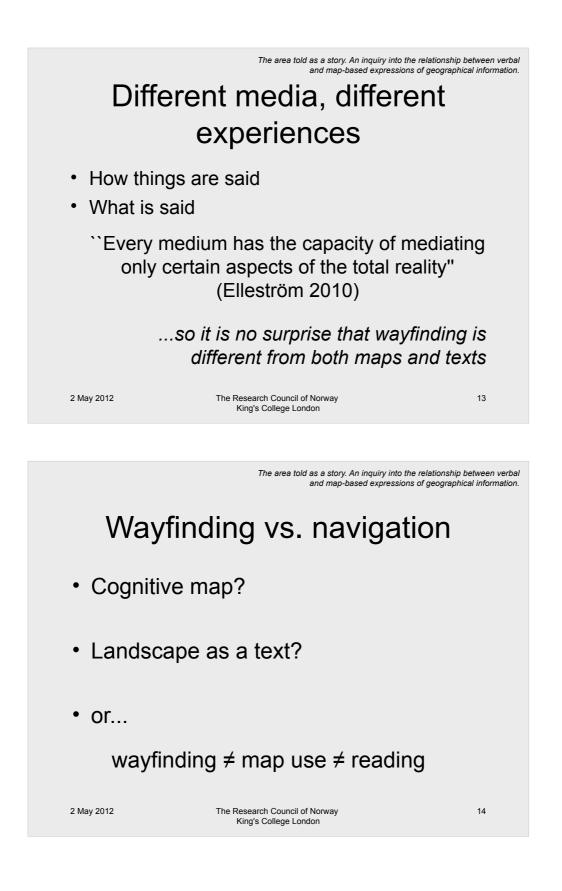
The area told as a story. An inquiry into the relationship between verbal and map-based expressions of geographical information. Too little: choices	
Deris Nyebyggerplatzer	
●frostvilgen	
Rede Quern berger Queetjen	
©Qvæ-Søen	Operis Nyebyggerplatzer
0 1000 2000	
	Processo Brancharter Brancharter Gradien
	0 1000 2000
2 May 2012 The	Research Council of Norway 9 King's College London

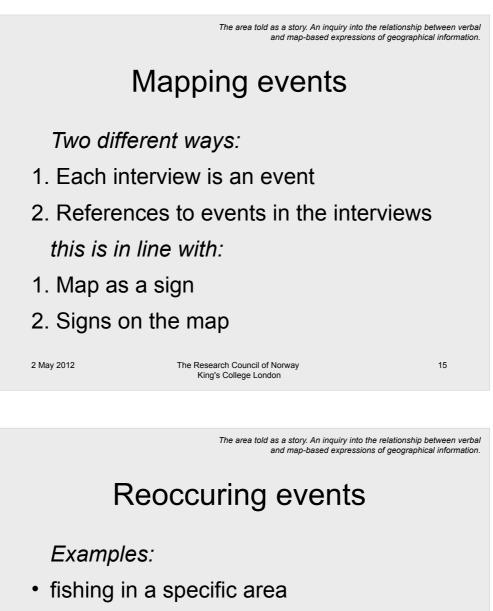




2 May 2012

The Research Council of Norway King's College London

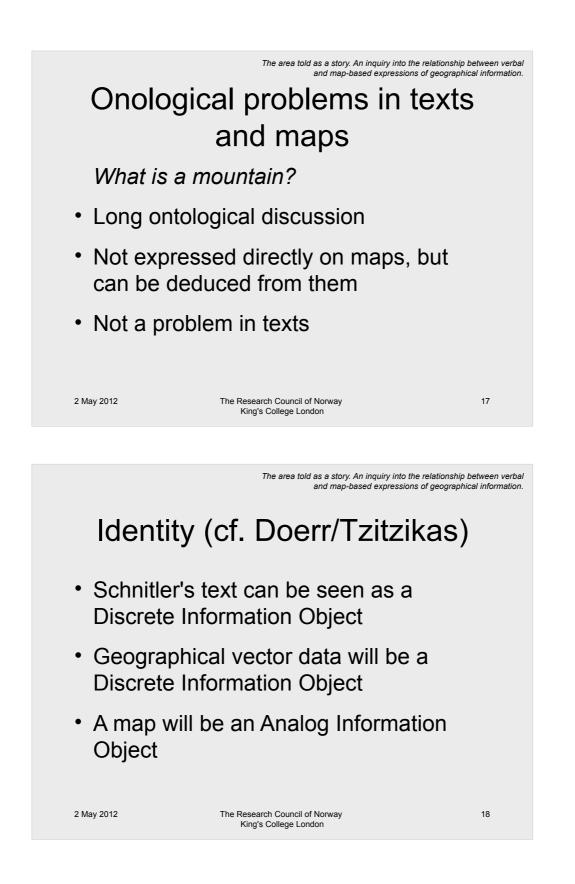




- millstone cutting at a specific mountain
  Past as well as future
- Land rights: seen as properties of the land; a sort of type

2 May 2012

The Research Council of Norway King's College London





2 May 2012

The Research Council of Norway King's College London